Drifting Clock and Lunar Cycle

Henry Gu Cao, Zhiliang Cao*

Abstract: An experiment is proposed, consisting of a Java UDP program that performs simple tests using two different servers connect by the internet. These tests can be repeated using the source code provided in the paper. The test results conclude that the two clocks, in different geographical locations, are drifting throughout the twenty four hour day.

Keywords: Atomic Clock, GPS, Gravity, Unified Field Theory, Relativity

1. Introduction

The Unified Field Theory (e.g. [1],[2]) proposes that space-time distortion due to the existence of celestial bodies causes gravity. The General Theory of Relativity (e.g. [3],[4]-[13]) predicts that the clocks can be changed when the gravity field varies; this explanation is the opposite, with the cause and effect reversed. A simple repeatable test was conducted for a few months in order to prove the Unified Field Theory. The complex clock drifting patterns that emerged mainly coincide with Lunar cycles.

The GPS (e.g. [14],[15]-[53]) system needs clocks accurate to the nanosecond. The existing network infrastructure can be used to study the behavior of computer clocks in two different locations. Since communication between the two locations takes time, clock drifting can be measured based on data collected over a twenty four hour period. This paper uses UDP as its data collection mechanism. The collected data is processed to remove linear clock drifting and faulty data. Instead of raw data, maximums, minimums, and arithmetic means of the collected data are used to prevent data overload on drawing software. The clock drifting can be explained with Unified Field Theory's time-space distortion compounding during the lunar cycle and complication of tide interferences.

2. UDP Experiment

2.1. UDP Program

In this experiment, there are two servers, one in New York, the other in Chicago. They are 1145 kilometers apart. The long distance introduced a delay of at least 3.3ms when going in one direction. The loop back delay will be 6.6ms.

A UDP program is implemented in Java to collect data. There is a server component and a client component. The client sends its time in nanoseconds to server. The server simply sends back its time in nanoseconds upon receiving the request.

For the main tests, the client ran in Chicago while the server ran in New York. Many tests were completed over a period of one month. One of the tests ran for 36 hours between July 2 and July 3, 2013. The following chart (fig. 1) displays the test result.



Fig. 1. One Day Clock Drifting Chart

There is noticeable clock drifting in the Fig. 1 chart. Coincidently, the drifting cycle mostly follow the phases (fig. 2) of the Moon and hours.

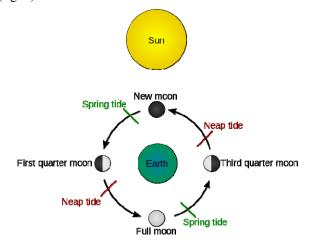


Fig. 2. Sun / Moon Cycle and Tide

A simple clock drifting distortion scenario would be a day with a New Moon. During a New Moon, the Sun and Moon are almost aligned. The layout in this scenario will be less complicated. It has a simple wave.

In the day of New Moon, the wave reaches to its top at 6PM and falls back to the bottom at 6AM. During the first quarter Moon phase, the clock drifting has no clear pattern. Even though the Sun only has 3% of Moon's tidal force, it can alter the clock drifting cycle due to the dissonance between Sun and Moon cycles.

3. Spacetime Distortion

3.1. Laplace's Tidal Equations

in 1776, Pierre-Simon Laplace formulated a single set of linear partial differential equations for a tidal flow described as a barotropic two-dimensional sheet flow. Coriolis effects are introduced as well as lateral forcing by gravity. Laplace obtained these equations by simplifying the fluid dynamic equations (e.g. [54],[55]-[76]).

3.2. Time Based Sea Level Prediction

Unified Field Theory (e.g. [1]) provides a simple explanation on the relationship between space time and energy. In this case, the Moon introduces compound distortions on Earth's gravity and rotational kinetic energy. If we know the relative clock speed of each location and Sun/Moon cycles, then, we can make Tidal Phases' (fig. 2) Prediction.

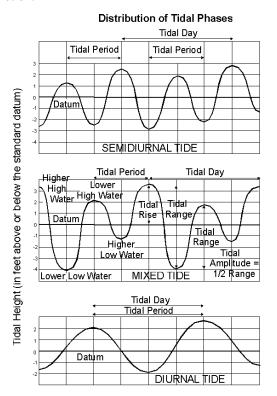


Fig. 3. One Day Tide Chart

Based on the Unified Field Theory, the energy E, force F (ma) and clock speed D are related.

 $F = ma = dE/ds = mc^2 dD/ds$

s: Distance of two points on the earth

a: Gravitational acceleration by Sun, Moon and Tide

For a unit mass, m = 1:

 $a = c^2 dD/ds$

The above force is along the earth surface. For a given time, the clock rate difference between New York and Chicago is:

$$\int_{s_1}^{s_2} a ds = c^2 \Delta D$$

Over the time, the clock will have observable drifting τ (t):

$$\tau(t) = \frac{1}{c^2} \int_0^t \int_{s_1}^{s_2} a ds dt = \int_0^t \Delta D dt$$
 (1)

Given that the Moon is at the East horizon and only the Moon gravity is considered:

$$a = 1.1 \times 10^{-7} g$$

The distance between Chicago and New York is 1145km. The clock drifting after one hour is:

$$\tau(t) = \frac{1.1*10^{-7}*9.8*1145000*3600}{299752458^2} = 495ns$$

The result above and the test result match very closely.

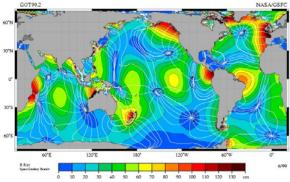


Fig. 4. M₂ tidal constituent

The gravity change due to the tide cycle can be calculated based on the M_2 tidal constituent (fig. 4), which is well studied (e.g. [77], [78]-[133]) and largely determined by ocean currents and the shape of the continents.

The clock drifting data are collected over a period of time (fig. 1). The removal of the average photon loop back time from chart provides clock drifting (1) chart for two cities. The gravitational acceleration a is:

$$a=a_{moon}+a_{sun}+a_{tide}$$
 Or,
$$a_{tide}=a-a_{moon}-a_{sun} \eqno(2)$$

The Sun and Moon cycles are consistent and predictable. If we know the time drifting function τ (t) for unit distance, (1) can be simplified to:

$$\frac{d\tau(t)}{dt} = \frac{a}{c^2} \tag{3}$$

The tide level M is related to the gravity acceleration introduced by tide:

$$M = k^* a_{tide}$$
 (4)

Or,

$$a_{tide} = c^2 d \tau (t)/dt - a_{moon} - a_{sun}$$
 (5)

3.3. Earthquake Gauging

Before a major Earthquake, abnormal changes of clock speed can be detected due to the gravity changes introduced by gradual deep earth mass movements close to the epicenter. The gradual gravity changes are related to the damages on the Crust and potential energy to be released during the Earthquake.

The continental drifting (fig. 5) helps to balance the mass distribution on the sphere by providing evenly distributed bodies of water for tide. We consider tide cycles to be main reason (e.g. [133]) behind continental drifting which is the source of Earthquake.

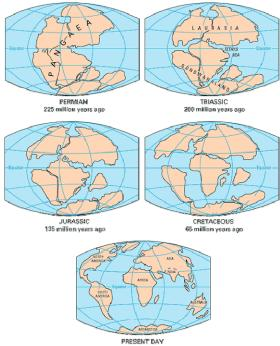


Fig. 5. Continental Drifting

4. Accurate Global Time

The atomic clock is one of the most accurate clocks. Subtle change in the gravity field causes variations (e.g. [134], [135]) in time locally. An accurate global time can be defined as the average atomic clock readings of clocks that are spatially evenly distributed.

4.1. Global Time

A dedicated network that links spatially evenly distributed atomic clocks across the world can provide a time relation table. The average times of the symmetrical locations in nanoseconds is the Global time. Two locations, Chicago and New York, can also provide reasonable accurate Global time using the average historic data

Each city has a time drift. The accurate global time is:

$$G(t) = t - \tau(t)$$

$$G(t) = t - \Delta(t)$$

$$G(t): Global time$$
(3)

t: Local Atomic time

 τ (t): Drifted time

The Drifted time is a function of local Atomic time. The accurate time provides important reference time for



Fig. 6. GPS Satellite

4.2. GPS with Less Satellites

GPS needs to get many visible Satellites (fig. 7) to make sure the time is accurate. The accurate global time is a drifted time G(t). If we know G(t), then, only three visible satellites are needs to determine a time and location accurately instead of eight satellites.

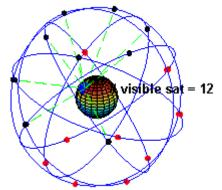


Fig. 7. GPS Satellites

5. Source Code for Data Collection

To collect data for this paper, the server was running at New York with the following command:

java DataGramLoop 9999

The client at Chicago was started after the server as follow:

java DataGramLoop < hostname > 9999 0 31 > result

The collected data will be saved to file result. Ideally, if there are two dedicated server with dedicated net work, the data can be cleaner.

Following is a Java class DataGramLoop used to collect our test data:

```
import java.net.DatagramPacket;
import java.net.DatagramSocket;
import java.net.InetAddress;
import java.util.Date;
public class DataGramLoop {
 static final long K = 1000L;
 static final long M = 1000000L;
 static final long B = 1000000000L;
 static\ long\ drift = 30L;
 static\ long\ lAdjust=0L;
 public static void main
  (String args[]) throws Exception {
  if(args.length == 1) {
   server(args[0]);
  else\ if\ (args.length == 2)\ \{
    client(args[0], args[1]);
  else\ if\ (args.length == 3) {
    lAdjust = Integer.parseInt(args[2]);
    client(args[0], args[1]);
  else\ if\ (args.length == 4) {
    lAdjust = Integer.parseInt(args[2]);
    drift = Integer.parseInt(args[3]);
    client(args[0], args[1]);
```

"Command line format for server: " +
"java DataGramLoop port");

else {

System.out.println(

```
System.out.println(
   "Command line format for client: " +
              "java DataGramLoop IP port " +
             "<adjust micro seconds> " +
             "<drift micro seconds per second>");
private static void server
 (String port_in)
    throws Exception {
 DatagramSocket serverSocket =
     new DatagramSocket(Integer.parseInt(port_in));
 byte[] receiveData = new byte[20];
 byte[] sendData = new byte[20];
 while (true) {
  DatagramPacket receivePacket =
       new DatagramPacket(receiveData,
    receiveData.length);
  serverSocket.receive(receivePacket);
  InetAddress IPAddress =
       receivePacket.getAddress();
  int port = receivePacket.getPort();
  long\ lNow = (long)(System.nanoTime() \% B)/K;
  sendData = l2b(lNow);
  DatagramPacket sendPacket =
       new DatagramPacket(sendData,
    sendData.length, IPAddress, port);
  serverSocket.send(sendPacket);
  long\ lServerReceived =
       b2l(receivePacket.getData());
private static void client
 (String IP_in, String port_in)
    throws Exception {
 DatagramSocket clientSocket =
      new DatagramSocket();
 InetAddress\ IPAddress =
      InetAddress.getByName(IP_in);
 byte[] sendData = null;
 byte[] receiveData = new byte[20];
 long lNow = System.nanoTime();
 try {
  long\ count\_out = 0L;
  while (true) {
   int count_in = 5;
   while (count_in --> 0) {
    lNow = now(count\ out);
    sendData = l2b(lNow);
    DatagramPacket sendPacket =
                new DatagramPacket(sendData,
       sendData.length,
                       IPAddress,
                       Integer.parseInt(port_in));
    clientSocket.send(sendPacket);
    DatagramPacket receivePacket =
               new DatagramPacket(receiveData,
       receiveData.length);
    clientSocket.receive(receivePacket);
    long lReceived = now(count_out);
    long lServerReceived =
               b2l(receivePacket.getData());
    long\ c2c = lReceived - lNow;
    long\ c2s = lServerReceived - lNow;
    c2c = normalize(c2c);
```

```
c2s = normalize(c2s);
     long s2c = c2c - c2s;
     Date\ now = new\ Date();
     System.out.println(now + ", " + 1 + ")
                 "," + c2s + "," + s2c + "," + c2c);
     Thread.sleep(2);
    Thread.sleep(K);
    count_out ++;
 catch (Exception e) {
  e.printStackTrace();
 clientSocket.close();
private static long now(long seconds) {
 return (System.nanoTime()/K +
      lAdjust + seconds * drift) % M;
private static long normalize(long v) {
 if (v > M) {
  v = v - M;
 else if (v < 0) {
  v = M + v;
 return v;
private static byte[] l2b(long l) {
 String b = "" + l;
 return b.getBytes();
private static long b2l(byte[] b) {
 String\ string = "";
  for(int \ i = 0; \ i < b.length; \ i++) \ \{
     string += (char)b[i];
  return Long.parseLong(string.trim());
```

6. Conclusion

Two clocks, in different geographical locations, are drifting throughout the twenty four hour day. The drifting is mainly determined by day and month cycles. The clock drifting data can be collected using a simple loopback UDP program with a dedicated communication line connecting two geographical locations with same latitude and different longitude.

The clock drifting data can be used to calculate sea level without expansive tide gauges.

A dedicated network that links spatially evenly distributed atomic clocks across the world can provide a clock drifting table for measured cities. The average times of the symmetrical locations in nanoseconds is the Global time.

Global time and drifted time can be used to provide better reference points for:

- 1. GPS with less Satellite;
- 2. Sea level calculation and prediction;
- 3. Earthquake Gauging.

References

- [1] Cao, Zhiliang, and Henry Gu Cao. "SR Equations without Constant One-Way Speed of Light." International Journal of Physics 1.5 (2013): 106-109.
- [2] Zhiliang Cao, and Henry Gu Cao. "Unified Field Theory", American Journal of Modern Physics. Vol. 2, No. 6, 2013, pp. 292-298. doi: 10.11648/j.ajmp.20130206.14. http://article.sciencepublishinggroup.com/pdf/10.11648.j.ajmp.201 30206.14.pdf
- [3] Einstein A. (1916 (translation 1920)), Relativity: The Special and General Theory, New York: H. Holt and Company
- [4] Will, Clifford M (August 1, 2010). "Relativity". Grolier Multimedia Encyclopedia. Retrieved 2010-08-01.
- [5] Will, Clifford M (August 1, 2010). "Space-Time Continuum". Grolier Multimedia Encyclopedia. Retrieved 2010-08-01.
- [6] Will, Clifford M (August 1, 2010). "Fitzgerald-Lorentz contraction". Grolier Multimedia Encyclopedia. Retrieved 2010-08-01.
- [7] Einstein, Albert (November 28, 1919). "Time, Space, and Gravitation". The Times.
- [8] Feynman, Richard Phillips; Morínigo, Fernando B.; Wagner, William; Pines, David; Hatfield, Brian (2002). Feynman Lectures on Gravitation. West view Press. p. 68. ISBN 0-8133-4038-1., Lecture 5
- [9] Roberts, T; Schleif, S; Dlugosz, JM (ed.) (20 07). "What is the experimental basis of Special Relativity?". Usenet Physics FAQ. University of California, Riverside. Retrieved 2010-10-31.
- [10] Michael Tooley (2000). Time, tense, and causation. Oxford University Press. p. 350. ISBN 978-0-19-825074-6.
- [11] Conventionality of Simultaneity entry by Allen Janis in the Stanford Encyclopedia of Philosophy, 2010
- [12] Jong-Ping Hsu, Yuan-Zhong Zhang (2001). Lorentz and Poincaré Invariance: 100 Years of Relativity. World Scientific. ISBN 978-981-02-4721-8.
- [13] Will, C.M (2006). "Special Relativity: A Centenary Perspective". In T. Damour, O. Darrigol, B. Duplantier und V. Rivasseau. Poincare Seminar 2005. Basel: Birkhauser. pp. 33–58. arXiv:gr-qc/0504085.17th General Conference on Weights and Measures (1983), Resolution 1,Zhang (1997), p 24
- [14] National Research Council (U.S.). Committee on the Future of the Global Positioning System; National Academy of Public Administration (1995). The global positioning system: a shared national asset: recommendations for technical improvements and enhancements. National Academies Press. p. 16. ISBN 0-309-05283-1., Chapter 1, p. 16
- [15] "Factsheets: GPS Advanced Control Segment (OCX)". Losangeles.af.mil. October 25, 2011. Retrieved November 6, 2011.
- [16] Astronautica Acta II, 25 (1956)
- [17] "GPS and Relativity". Astronomy.ohio-state.edu. Retrieved November 6, 2011.
- [18] Guier, William H.; Weiffenbach, George C. (1997). "Genesis of Satellite Navigation". John Hopkins APL Technical Digest 19 (1): 178–181.
- [19] Steven Johnson (2010), Where good ideas come from, the natural history of innovation, New York: Riverhead Books
- [20] Helen E. Worth and Mame Warren (2009). Transit to Tomorrow. Fifty Years of Space Research at The Johns Hopkins University Applied Physics Laboratory.
- [21] Catherine Alexandrow (Apr-2008). "The Story of GPS".
- [22] DARPA: 50 Years of Bridging the Gap. Apr-2008.
- [23] Jerry Proc. "Omega". Jproc.ca. Retrieved December 8, 2009.
- [24] "Why Did the Department of Defense Develop GPS?". Trimble Navigation Ltd. Archived from the original on October 18, 2007. Retrieved January 13, 2010.
- [25] "Charting a Course Toward Global Navigation". The Aerospace Corporation. Retrieved January 14, 2010.[dead link]
- [26] "A Guide to the Global Positioning System (GPS) GPS Timeline". Radio Shack. Retrieved January 14, 2010.
- [27] "SECOR Chronology". Mark Wade's Encyclopedia Astronautica. Retrieved January 19, 2010.
- [28] "MX Deployment Reconsidered." Retrieved: 7 June 2013.
- [29] Michael Russell Rip, James M. Hasik (2002). The Precision Revolution: GPS and the Future of Aerial Warfare. Naval Institute Press. p. 65. ISBN 1-55750-973-5. Retrieved January 14, 2010.
- [30] "ICAO Completes Fact-Finding Investigation". International Civil Aviation Organization. Retrieved September 15, 2008. [dead link]

- [31] "United States Updates Global Positioning System Technology". America.gov. February 3, 2006.
- [32] The Global Positioning System Assessing National Policies, by Scott Pace, Gerald P. Frost, Irving Lachow, David R. Frelinger, Donna Fossum, Don Wassem, Monica M. Pinto, Rand Corporation, 1995, Appendix B, GPS History, Chronology, and Budgets
- [33] "GPS & Selective Availability Q&A". [1]. Retrieved May 28, 2010.[dead link]
- [34] "GPS Modernization Fact Sheet". U.S. Air Force.[dead link]
- [35] GPS Wing Reaches GPS III IBR Milestone in InsideGNSS November 10, 2008
- [36] "GPS almanacs". Navcen.uscg.gov. Retrieved October 15, 2010.
- [37] Dietrich Schroeer, Mirco Elena (2000). Technology Transfer. Ashgate. p. 80. ISBN 0-7546-2045-X. Retrieved May 25, 2008.
- [38] Michael Russell Rip, James M. Hasik (2002). The Precision Revolution: GPS and the Future of Aerial Warfare. Naval Institute Press. ISBN 1-55750-973-5. Retrieved May 25, 2008.
- [39] "AF Space Command Chronology". USAF Space Command. Retrieved June 20, 2011.
- [40] "FactSheet: 2nd Space Operations Squadron". USAF Space Command. Retrieved June 20, 2011.
- [41] The Global Positioning System: Assessing National Policies, p.245. RAND corporation
- [42] "USNO NAVSTAR Global Positioning System". U.S. Naval Observatory. Retrieved January 7, 2011.
- [43] National Archives and Records Administration. U.S. Global Positioning System Policy. March 29, 1996.
- [44] "National Executive Committee for Space-Based Positioning, Navigation, and Timing". Pnt.gov. Retrieved October 15, 2010.[dead link]
- [45] "Assisted-GPS Test Calls for 3G WCDMA Networks". 3g.co.uk. November 10, 2004. Retrieved November 24, 2010.
- [46] This story was written by 010907 (September 17, 2007).
 "losangeles.af.mil". losangeles.af.mil. Retrieved October 15, 2010.
- [47] Johnson, Bobbie (May 19, 2009). "GPS system 'close to breakdown'". The Guardian (London). Retrieved December 8, 2009
- [48] Coursey, David (May 21, 2009). "Air Force Responds to GPS Outage Concerns". ABC News. Retrieved May 22, 2009.
- [49] "Air Force GPS Problem: Glitch Shows How Much U.S. Military Relies On GPS". Huffingtonpost.comm. June 1, 2010. Retrieved October 15, 2010.
- [50] "Contract Award for Next Generation GPS Control Segment Announced". Retrieved December 14, 2012.
- [51] "United States Naval Observatory (USNO) GPS Constellation Status". Retrieved October 13, 2009.
- [52] United States Naval Observatory. GPS Constellation Status. Retrieved December 20, 2008.
- [53] "United Launch Alliance GPS IIF-2". United Launch Alliance. Retrieved July 16, 2011.
- [54] Rice University Galileo's Theory of the Tides by Rossella Gigli, retrieved 10 March 2010
- [55] "The Laplace Tidal Equations and Atmospheric Tides".
- [56] A T Doodson (1921), "The Harmonic Development of the Tide-Generating Potential", Proceedings of the Royal Society of London. Series A, Vol. 100, No. 704 (Dec. 1, 1921), pp. 305-329.
- [57] S Casotto, F Biscani, "A fully analytical approach to the harmonic development of the tide-generating potential accounting for precession, nutation, and perturbations due to figure and planetary terms", AAS Division on Dynamical Astronomy, April 2004, vol.36(2), 67.
- [58] D E Cartwright, "Tides: a scientific history", Cambridge University Press 2001, at pages 163-4.
- [59] See e.g. T D Moyer (2003), "Formulation for observed and computed values of Deep Space Network data types for navigation", vol.3 in Deep-space communications and navigation series, Wiley (2003), e.g. at pp.126-8.
- [60] NOAA. "Eastport, ME Tidal Constituents". NOAA. Retrieved 2012-05-22
- [61] Tidal theory website South African Navy Hydrographic Office
- [62] "Dynamic theory for tides". Oberlin.edu. Retrieved 2012-06-02.
- [63] "Dynamic Theory of Tides".
- [64] "Dynamic Tides In contrast to "static" theory, the dynamic theory of tides recognizes that water covers only three-quarters o". Web.vims.edu. Retrieved 2012-06-02.
- [65] "The Dynamic Theory of Tides". Coa.edu. Retrieved 2012-06-02.
- [66] https://beacon.salemstate.edu/~lhanson/gls214/gls214_tides

- [67] "Tides building, river, sea, depth, oceans, effects, important, largest, system, wave, effect, marine, Pacific". Waterencyclopedia.com. 2010-06-27. Retrieved 2012-06-02.
- [68] "TIDES". Ocean.tamu.edu. Retrieved 2012-06-02.
- [69] Floor Anthoni. "Tides". Seafriends.org.nz. Retrieved 2012-06-02.
- [70] "The Cause & Nature of Tides".
- [71] "Shelf and Coastal Oceanography". Es.flinders.edu.au. Retrieved 2012-06-02.
- [72] "Scientific Visualization Studio TOPEX/Poseidon images". Svs.gsfc.nasa.gov. Retrieved 2012-06-02.
- [73] "TOPEX/Poseidon Western Hemisphere: Tide Height Model: NASA/Goddard Space Flight Center Scientific Visualization Studio: Free Download & Streaming: Internet Archive". Archive.org. Retrieved 2012-06-02.
- [74] http://www.geomag.us/info/Ocean/m2_CHAMP+longwave_SSH. swf
- [75] "OSU Tidal Data Inversion". Volkov.oce.orst.edu. Retrieved 2012-06-02.
- [76] "Dynamic and residual ocean tide analysis for improved GRACE de-aliasing (DAROTA)".
- [77] Reddy, M.P.M. & Affholder, M. (2002). Descriptive physical oceanography: State of the Art. Taylor and Francis. p. 249. ISBN 90-5410-706-5. OCLC 223133263 47801346.
- [78] Hubbard, Richard (1893). Boater's Bowditch: The Small Craft American Practical Navigator. McGraw-Hill Professional. p. 54. ISBN 0-07-136136-7. OCLC 44059064.
- [79] Coastal orientation and geometry affects the phase, direction, and amplitude of amphidromic systems, coastal Kelvin waves as well as resonant seiches in bays. In estuaries seasonal river outflows influence tidal flow.
- [80] "Tidal lunar day". NOAA. Do not confuse with the astronomical lunar day on the Moon. A lunar zenith is the Moon's highest point in the sky.
- [81] Mellor, George L. (1996). Introduction to physical oceanography. Springer. p. 169. ISBN 1-56396-210-1.
- [82] Tide tables usually list mean lower low water (mllw, the 19 year average of mean lower low waters), mean higher low water (mhlw), mean lower high water (mlhw), mean higher high water (mhhw), as well as perigean tides. These are mean values in the sense that they derive from mean data. "Glossary of Coastal Terminology: H–M". Washington Department of Ecology, State of Washington. Retrieved 5 April 2007.
- [83] "Types and causes of tidal cycles". U.S. National Oceanic and Atmospheric Administration (NOAA) National Ocean Service (Education section).
- [84] Swerdlow, Noel M.; Neugebauer, Otto (1984). Mathematical astronomy in Copernicus's De revolutionibus, Volume 1. Springer-Verlag. p. 76. ISBN 0-387-90939-7.
- [85] Plait, Phil (11 March 2011). "No, the "supermoon" didn't cause the Japanese earthquake". Discover Magazine. Retrieved 16 May 2012
- [86] Rice, Tony (4 May 2012). "Super moon looms Saturday". WRAL-TV. Retrieved 5 May 2012.
- [87] U.S. National Oceanic and Atmospheric Administration (NOAA) National Ocean Service (Education section), map showing world distribution of tide patterns, semi-diurnal, diurnal and mixed semidiurnal
- [88] Thurman, H.V. (1994). Introductory Oceanography (7 ed.). New York, NY: Macmillan. pp. 252–276.ref
- [89] Ross, D.A. (1995). Introduction to Oceanography. New York, NY: HarperCollins. pp. 236–242.
- [90] Le Provost, Christian (1991). Generation of Overtides and compound tides (review). In Parker, Bruce B. (ed.) Tidal Hydrodynamics. John Wiley and Sons, ISBN 978-0-471-51498-5
- [91] Accad, Y. & Pekeris, C.L. (November 28, 1978). "Solution of the Tidal Equations for the M2 and S2 Tides in the World Oceans from a Knowledge of the Tidal Potential Alone". Philosophical Transactions of the Royal Society of London. Series A, Mathematical and Physical Sciences 290 (1368): 235–266.
- [92] "Tide forecasts". New Zealand: National Institute of Water & Atmospheric Research. Retrieved 2008-11-07. Including animations of the M2, S2 and K1 tides for New Zealand.
- [93] Schureman, Paul (1971). Manual of harmonic analysis and prediction of tides. U.S. Coast and geodetic survey. p. 204.
- [94] Lisitzin, E. (1974). "2 "Periodical sea-level changes: Astronomical tides"". Sea-Level Changes, (Elsevier Oceanography Series) 8. p. 5.

- [95] "What Causes Tides?". U.S. National Oceanic and Atmospheric Administration (NOAA) National Ocean Service (Education section).
- [96] See for example, in the 'Principia' (Book 1) (1729 translation), Corollaries 19 and 20 to Proposition 66, on pages 251–254, referring back to page 234 et seq.; and in Book 3 Propositions 24, 36 and 37, starting on page 255.
- [97] Wahr, J. (1995). Earth Tides in "Global Earth Physics", American Geophysical Union Reference Shelf #1,. pp. 40–46.
- [98] Zuosheng, Y.; Emery, K.O. & Yui, X. (July 1989). "Historical Development and Use of Thousand-Year-Old Tide-Prediction Tables". Limnology and Oceanography 34 (5): 953–957. doi:10.4319/lo.1989.34.5.0953.
- [99] Cartwright, David E. (1999). Tides: A Scientific History. Cambridge, UK: Cambridge University Press.
- [100] Case, James (March 2000). "Understanding Tides—From Ancient Beliefs to Present-day Solutions to the Laplace Equations". SIAM News 33 (2).
- [101] Doodson, A.T. (December, 1921). "The Harmonic Development of the Tide-Generating Potential". Proceedings of the Royal Society of London. Series A 100 (704): 305–329. Bibcode:1921RSPSA.100..305D. doi:10.1098/rspa.1921.0088.
- [102] Casotto, S. & Biscani, F. (April 2004). "A fully analytical approach to the harmonic development of the tide-generating potential accounting for precession, nutation, and perturbations due to figure and planetary terms". AAS Division on Dynamical Astronomy 36 (2): 67.
- [103] Moyer, T.D. (2003) "Formulation for observed and computed values of Deep Space Network data types for navigation", vol. 3 in Deep-space communications and navigation series, Wiley, pp. 126–8, ISBN 0471445355.
- [104] According to NASA the lunar tidal force is 2.21 times larger than the solar.
- [105] See Tidal force Mathematical treatment and sources cited there.
- [106] Munk, W.; Wunsch, C. (1998). "Abyssal recipes II: energetics of tidal and wind mixing". Deep Sea Research Part I Oceanographic Research Papers 45 (12): 1977. Bibcode:1998DSRI...45.1977M. doi:10.1016/S0967-0637(98)00070-3.
- [107] Ray, R.D.; Eanes, R.J.; Chao, B.F. (1996). "Detection of tidal dissipation in the solid Earth by satellite tracking and altimetry". Nature 381 (6583): 595. Bibcode:1996Natur.381..595R. doi:10.1038/381595a0.
- [108] Lecture 2: The Role of Tidal Dissipation and the Laplace Tidal Equations by Myrl Hendershott. GFD Proceedings Volume, 2004, WHOI Notes by Yaron Toledo and Marshall Ward.
- [109] Flussi e riflussi. Milano: Feltrinelli. 2003. ISBN 88-07-10349-4.
- [110] van der Waerden, B.L. (1987). "The Heliocentric System in Greek, Persian and Hindu Astronomy". Annals of the New York Academy of Sciences 500 (1): 525–545 [527]. Bibcode:1987NYASA.500..525V. doi:10.1111/j.1749-6632.1987.tb37224.x.
- [111] Cartwright, D.E. (1999). Tides, A Scientific History: 11, 18
- [112] "The Doodson–Légé Tide Predicting Machine". Proudman Oceanographic Laboratory. Retrieved 2008-10-03.
- [113] Glossary of Meteorology American Meteorological Society.
- [114] Webster, Thomas (1837). The elements of physics. Printed for Scott, Webster, and Geary. p. 168.
- [115] "FAQ". Retrieved June 23, 2007.
- [116] O'Reilly, C.T.R.; Ron Solvason and Christian Solomon (2005).
 "Where are the World's Largest Tides". In Ryan, J. BIO Annual Report "2004 in Review" (in English) (Washington, D.C.: Biotechnol. Ind. Org.): 44–46.
- [117] Charles T. O'reilly, Ron Solvason, and Christian Solomon. "Resolving the World's largest tides", in J.A Percy, A.J. Evans, P.G. Wells, and S.J. Rolston (Editors) 2005: The Changing Bay of Fundy-Beyond 400 years, Proceedings of the 6th Bay of Fundy Workshop, Cornwallis, Nova Scotia, Sept. 29, 2004 to October 2, 2004. Environment Canada-Atlantic Region, Occasional Report no. 23. Dartmouth, N.S. and Sackville, N.B.
- [118] "English Channel double tides". Bristolnomads.org.uk. Retrieved 2012-08-28.
- [119] To demonstrate this Tides Home Page offers a tidal height pattern converted into an .mp3 sound file, and the rich sound is quite different from a pure tone.
- [120] Center for Operational Oceanographic Products and Services, National Ocean Service, National Oceanic and Atmospheric Administration (January 2000). "Tide and Current Glossary". Silver Spring, MD.
- [121] Harmonic Constituents, NOAA.

- [122] Society for Nautical Research (1958). The Mariner's Mirror. Retrieved 2009-04-28.
- [123] Bos, A.R.; Gumanao, G.S.; van Katwijk, M.M.; Mueller, B.; Saceda, M.M. & Tejada, R.P. (2011). "Ontogenetic habitat shift, population growth, and burrowing behavior of the Indo-Pacific beach star Archaster typicus (Echinodermata: Asteroidea)". Marine Biology 158 (3): 639–648. doi:10.1007/s00227-010-1588-0.
- [124] Bos, A.R. & Gumanao, G.S. (2012). "The lunar cycle determines availability of coral reef fishes on fish markets". Journal of Fish Biology 81 (6): 2074–2079. doi:10.1111/j.1095-8649.2012.03454.x. PMID 23130702.
- [125] Darwin, Charles (1871). The Descent of Man, and Selection in Relation to Sex. London: John Murray.
- [126] Le Lacheur, Embert A. Tidal currents in the open sea: Subsurface tidal currents at Nantucket Shoals Light Vessel Geographical Review, April 1924. Accessed: 4 February 2012.
- [127] "Do the Great Lakes have tides?". Great Lakes Information Network. October 1, 2000. Retrieved 2010-02-10.
- [128] Calder, Vince. "Tides on Lake Michigan". Argonne National Laboratory. Retrieved 2010-02-10.
- [129] Dunkerson, Duane. "moon and Tides". Astronomy Briefly. Retrieved 2010-02-10.
- [130] Arnaudon, L. et al. (1993). "Effects of Tidal Forces on the Beam Energy in LEP". PAC (IEEE).
- [131] Takao, M. & Shimida, T. (2000). "Long term variation of the circumference of the spring-8 storage ring". Proceedings of EPAC (Vienna, Austria).
- [132] Tanaka, Sachiko (2010). "Tidal triggering of earthquakes precursory to the recent Sumatra megathrust earthquakes of 26 December 2004 (Mw9.0), 28 March 2005 (Mw8.6), and 12 September 2007 (Mw8.5)". Geophys. Res. Lett. 37 (2): L02301. Bibcode:2010GeoRL..3702301T. doi:10.1029/2009GL041581.
- [133] Nurmi, P., Valtonen, M.J. & Zheng, J.Q. (2001). "Periodic variation of Oort Cloud flux and cometary impacts on the Earth and Jupiter". Monthly Notices of the Royal Astronomical Society 327 (4): 1367–1376. Bibcode:2001MNRAS.327.1367N. doi:10.1046/j.1365-8711.2001.04854.x.
- [134] Hafele, J. C., Keating, R. E.: Around-the-World Atomic Clocks: Predicted Relativistic Time Gains, Science, 177, 166-168 (1972)
- [135] Arindam Sinha: The Gravitational origin of Velocity Time Dilation. http://www.vixra.org/pdf/1310.0262v1.pdf